## Highway Performance Monitoring System (HPMS): Concepts, Data Collection & Reporting Requirements



### **HPMS Data Reporting Requirements**

- Lesson 1: Sections & Sample Panel ID File Structure
- Lesson 2: Pavement Data Items & TPM PM2 Rulerelated Modifications
- Lesson 3: Special Networks Data Items

### **Lesson One**

## Sections and Sample Panel Identification File Structures



### **Sections Dataset File Structure**

	Field Number	Field Name			
	1	Year_Record			
	2	State_Code			
	3	Route_ID			
	4	Begin_Point			
	5	End_Point			
Section	6	Data_Item			
	7	Section_Length			
	8	Nalue_Numeric			
	9	Value_Text			
	10	Value_Date			
	11	Comments (optional)			

- Used to report the State's roadway attribute data (at most, 70 data items)
- Contains 11 data fields
  - 7 required fields
  - o 3 item-dependent fields
  - o 1 optional field
- Data Types
  - o Numeric
  - o Text
  - o Date

## **Inventory Data Items**

- Functional System
- Urban Code
- Facility Type
- Structure Type
- Access Control
- Ownership
- Through Lanes
- Managed Lane
   Operations Type
- Managed Lanes

- Peak Lanes
- Counter-peak Lanes
- Right Turn Lanes
- Left Turn Lanes
- Speed Limit
- Toll Charged
- Toll Type
- County Code
- Maintenance & Operations
- Directional Through Lanes

Data Items shown in **blue** are required to be reported for all public roads.

Data Items shown in **magenta** are required to be reported for all Federal-aid roads

Data Items shown in **bold** are used will be used for TPM PM2 rule analysis

### **Route & Traffic Data Items**

- Route Number
- Route Signing
- Route Qualifier
- Alternative Route Name
- Annual Average Daily Travel (AADT)
- Single-unit Truck & Bus AADT
- Percent Peak Singleunit Trucks & Buses
- Combination Truck
   AADT

- Percent Peak
   Combination Trucks
- K-factor
- Directional Factor
- Future AADT
- Signal Type
- Percent Green Time
- No. of Signalized, Stop Sign, Type-Other Intersections
- Capacity

Data Items shown in magenta are required to be reported for all Federal-aid roads

### **Geometric Data Items**

- Lane Width
- Median Type
- Median Width
- Shoulder Type
- Right Shoulder Width
- Left Shoulder Width
- Peak Parking

- Widening Obstacles
- Widening Potential
- Curve Classification
- Terrain Type
- Grade Classification
- Percent Passing Sight Distance

### **Pavement Data Items**

- International Roughness Index (IRI)
- Present
   Serviceability Rating
   (PSR)
- Surface Type
- Rutting
- Faulting
- Cracking Percent

- Year of Last Improvement
- Year of Last Construction
- Last Overlay Thickness
- Thickness Rigid
- Thickness Flexible
- Base Type
- Base Thickness
- Climate Zone
- Soil Type

## **Special Networks Data Items**

- National Highway System (NHS)
- Strategic Highway Network (STRAHNET)
- National Truck Network (NN)
- Future NHS (Planned/Unbuilt NHS)

## **Example Sections Dataset**

```
Year_Record|State_Code|Route_ID|Begin_Point|End_Point|Data_Item|Section_Length|Value_Numeric|Value_Text|Value_Date|Comments

2009|41|000100200S00|0.75|AADT|0.75|14800|Factored '06 AADT||

2009|41|000100200S00|0.75|5.32|AADT|4.57|14700||4/2009|Est. AADT

2009|41|000100200S00|0.10|IRI|0.10|118||3/2009|

2009|41|000100200S00|0.10|0.20|IRI|0.10|94||5/2008|

2009|41|000100200S00|0.20|0.30|IRI|0.10|66||4/2008|

2009|41|000100200S00|0|0.75|Through_Lanes|0.75|4|||

2009|41|000100200S00|0.75|5.32|Through_Lanes|4.57|4|||Widened in '08
```

## Sample Panel Identification Dataset File Structure

	Field Number	Field Name
	1	Year_Record
	2	State_Code
Consideration of	3	Route_ID
Sample Panel Section	4	Begin_Point
000	5	End_Point
	6	Section_Length
	7	Sample_ID

- Used to report the location of the State's sample sections
- Contains 7 data fields
- Data Types
  - Numeric
  - o Text

## Sample Panel ID Dataset

```
Year_Record|State_Code|Route_ID|Begin_Point|End_Point|Section_Length|Sample_ID

2009|41|000100200S00|0|0.75|0.75|111

2009|41|000100200S00|0|0.75|0.75|113

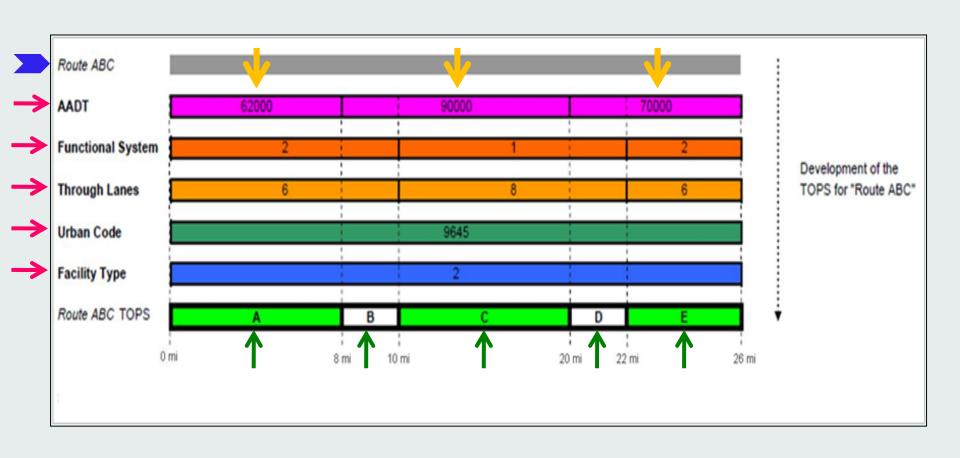
2009|41|000100200S00|0.75|5.32|4.57|114

2009|41|000100200S00|5.32|5.69|0.37|115

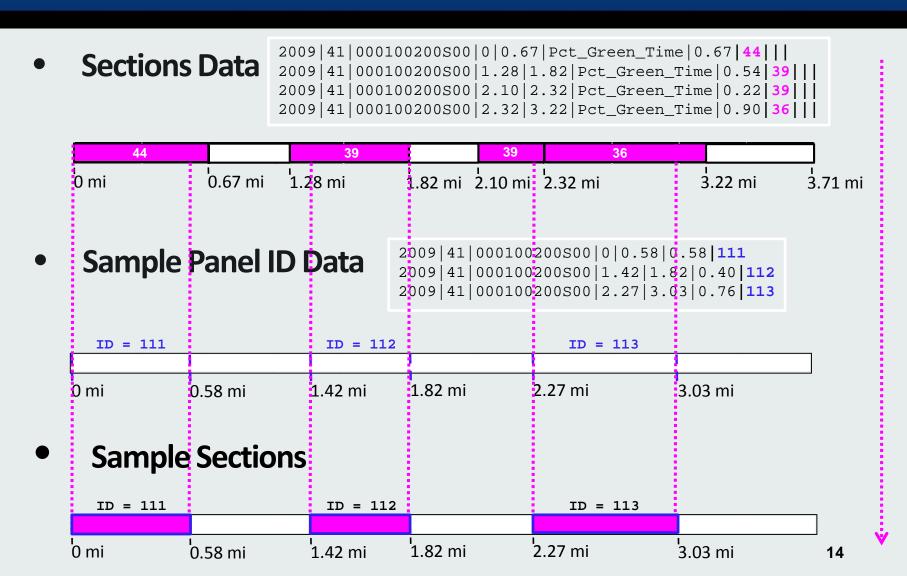
2009|41|000100200S00|0|0.75|0.75|116

2009|41|000100200S00|.75|5.32|4.57|117
```

## **TOPS Development Process**



# Sections and Sample Panel ID Datasets - Relationship



## Data Aggregation/Calculation

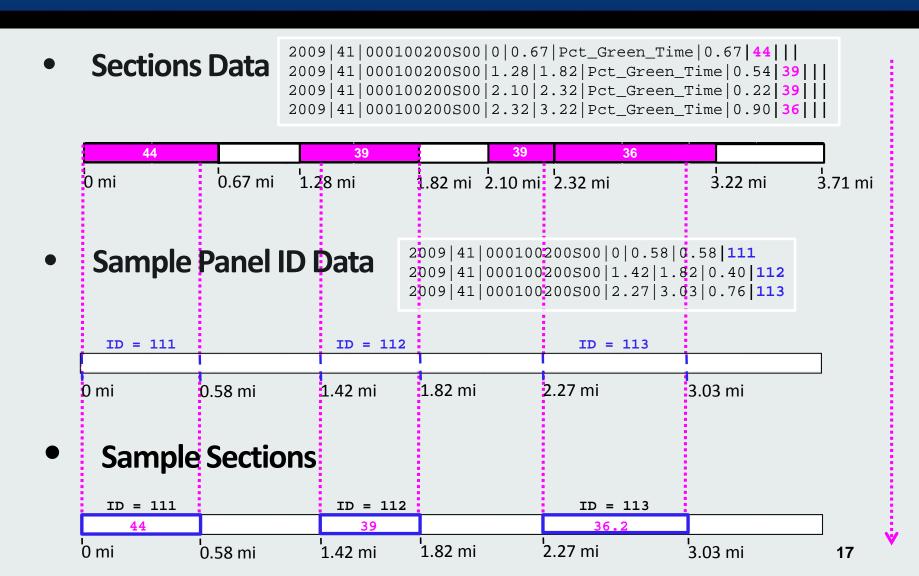
- In most cases, Sections data can be reported for any given extent
- FHWA applies business rules to Sections data for sample data purposes
- Business rules are used to calculate roadway section-specific values for each applicable data item

## Data Aggregation Rules and Calculation Methods

Item Number	Data Item	Method		
1	F_System *	No Calculation Required		
2	Urban_Code *	No Calculation Required		
3	Facility_Type *	No Calculation Required		
4	Structure_Type	No Calculation Required		
5	Access_Control	Predominance		
6	Ownershp	Predominance		
7	Through_Lanes *	No Calculation Required		
8	HOV_Type	Predominance		
9	HOV_Lanes ***	Predominance		
10	Peak_Lanes	Predominance		
11	Counter_Peak_Lanes	Predominance		
12	Turn_Lanes_R	Predominance		
13	Turn_Lanes_L	Predominance		
14	Speed_Limit	Predominance		
15	Toll_Charged	Predominance		
16	Toll_Type	Predominance		
17	Route_Number	Predominance		
18	Route_Signing	Predominance		
19	Route_Qualifier	Predominance		
20	Alternative_Route_Name	Predominance		
21	AADT *	No Calculation Required#		
22	AADT_Single_Unit	Weighted Averaging		
23	Pct_ Peak_ Single	Weighted Averaging		

- Combination
- Minimum Value
- Predominance
- Weighted Averaging

# Aggregating/Calculating Sample Section Values



## Questions???



### **Lesson Two**

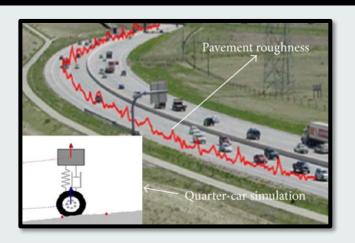
## Pavement Data Items & TPM PM2 Rule-related Modifications



## **Lesson Topics**

- Pavement Data & Distress Items
- PM2 Rule Modifications
- Data Collection/Reporting Guidance
- Coding Scenarios
- Directional Reporting Options

### Pavement Data & Distress Items



### IRI (International Roughness Index):

- Road roughness measurement
- Required for all surface types
- Reported in inches/mile



### PSR (Pavement Serviceability Rating):

- Visual inspection-based pavement condition rating
- Can be reported in lieu of IRI
- Reported/coded on scale of 0 (poor) to 5 (very good, in units of tenths (e.g., 4.2)

## Pavement Data & Distress Items (cont'd)



### **Rutting**:

- Longitudinal surface depressions in asphalt pavement
- Required for asphalt pavements
- Reported as the average depth of ruts on a section to the nearest 0.01 inch



### Faulting:

- Vertical misalignment of joints in Jointed Concrete Pavement
- Req. for jointed-concrete pavements
- Reported as average/mean absolute faulting to the nearest 0.01 inch

## Pavement Data & Distress Items (cont'd)



### **Cracking Percent**:

- Percentage of pavement surface exhibiting cracking
- Required for all surface types
- Reported as percent of section area or slabs to the nearest 1%



Source: http://www.publicdomainpictures.net/pictures/100000/na hled/background-1411379004Euy.jpg

### **Surface Type:**

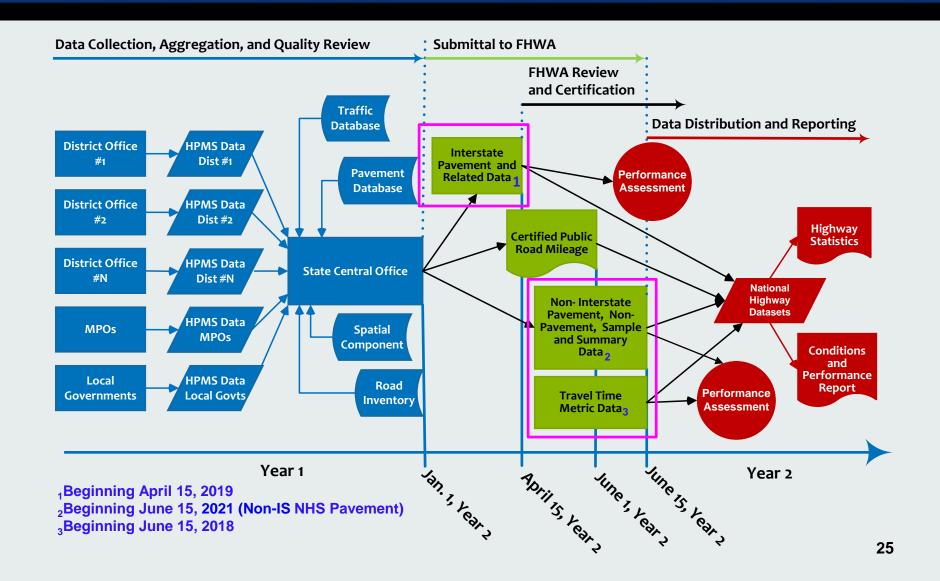
- One of 11 FHWA surface type codes determined from visual inspection or construction records
- Preservation treatments of < 0.5 in. compacted material shall be excluded surface type determination

## Pavement Data Item Requirements by Surface Type

#### Reference: HPMS Field Manual - Table 4.5

Code	IRI	PSR	Rutting	Faulting	Cracking Percent	Thickness Rigid	Thickness Flexible
1 - Unpaved							
2 - Bituminous	in/mi	0.1-5.0	0.01"		Fatigue % area		0.5"
3 - JPCP (includes whitetopping)	in/mi	0.1-5.0		0.01"	% cracked slabs	0.5"	0.5" include for white- topping only
4 - JRCP (includes whitetopping)	in/mi	0.1-5.0		0.01"	% cracked slabs	0.5"	0.5" include for white- topping only
5 - CRCP	in/mi	0.1-5.0			Punchout/long. /patch % area	0.5"	
6 - Composite (AC / AC)	in/mi	0.1-5.0	0.01"		Fatigue % area		0.5"
7 - Composite (AC / JCP)	in/mi	0.1-5.0	0.01"		Fatigue % area	0.5"	0.5"
8 - Composite (Bituminous / CRCP)	in/mi	0.1-5.0	0.01"		Fatigue % area	0.5"	0.5"
9 - Composite (Unbonded JC / PCC)	in/mi	0.1-5.0		0.01"	% cracked slabs	0.5"	
10 - Composite (Bonded JC / PCC)	in/mi	0.1-5.0		0.01"	% cracked slabs	0.5"	
11 - Other (e.g., brick, cobblestone, etc.)	in/mi	0.1-5.0					

### **HPMS Workflow / Timeline**



## 2017 Pavement & Bridge Condition Rule (PM2)-related Modifications

		<u>Pre-PM2</u>			<u>Post-PM2</u>			
<u>Data</u> <u>Item</u>	Roadway System	<u>Extent</u>	Collection Cycle	<u>Direction</u>	<u>Extent</u>	Collection Cycle	<u>Direction</u>	
IRI	Interstate (IS)	Full Extent	Annual	Inventory	Full Extent	Annual	Inventory*	
	Non-IS NHS	Full Extent	Annual	Inventory	Full Extent	Biennial	Inventory	
Surface	Interstate (IS)	Sample	Biennial	Inventory	Full Extent	Annual	Inventory*	
Туре	Non-IS NHS	Sample	Biennial	Inventory	Full Extent	Biennial	Inventory	
Rutting	Interstate (IS)	Sample	Biennial	Inventory	Full Extent	Annual	Inventory*	
	Non-IS NHS	Sample	Biennial	Inventory	Full Extent	Biennial	Inventory	
Faulting	Interstate (IS)	Sample	Biennial	Inventory	Full Extent	Annual	Inventory*	
	Non-IS NHS	Sample	Biennial	Inventory	Full Extent	Biennial	Inventory	
Cracking Percent	Interstate (IS)	Sample	Biennial	Inventory	Full Extent	Annual	Inventory*	
	Non-IS NHS	Sample	Biennial	Inventory	Full Extent	Biennial	Inventory	

<sup>\*</sup>States can opt to report distress data independently for divided Interstate highway sections

## Pavement Data Collection/Reporting Guidance

- Collect in the rightmost through lane or one consistent lane
- Collect and report in uniform section lengths of 0.1 mi. (528 ft.); sections shall not exceed 0.11 mi.

 PSR, Rutting, Faulting, Cracking shall be collected for milepoint limits (i.e., sections) that are consistent with

those reported for IRI

## Pavement Data Collection/Reporting Guidance (cont'd)

- The following codes must be used to specify why data could not be collected on an NHS section
  - A: Construction Roadway under construction
  - B: Closure Roadway closed to traffic
  - C: Disaster Roadway is in area declared as a disaster zone
  - D: Deterioration Roadway too deteriorated to measure and already rated "poor"
  - E: Other E.g. section added to NHS post data collection

## Pavement Data Collection/Reporting Guidance (cont'd)

- Report existing values until they can be replaced by newly measured values
- Use Value Text field (Field 9) to indicate why measured value has not been reported for NHS sections
- An estimated date can be provided when exact collection date is unavailable

## Data Item 47 (IRI): Coding

#### **Pertinent Fields to be Coded:**

- Field 6 = Data Item ("IRI")
- Field 8 = Value Numeric (e.g. '94')
- Field 9 = Not required
- Field 10 = Value Date (e.g. "10/2016")

### **Example Record:**

2017 | 41 | 123A | 0 | 0.10 | IRI | 0.10 | 94 | ----- | 10/2016 | -----

## Data Item 47 (IRI): Coding (cont'd)

#### Pertinent Fields to be Coded:

- Field 6 = Data Item ("IRI")
- Field 8 = Value Numeric
- Field 9 = Value Text ("A", for Construction)
- Field 10 = Value Date

### **Example Record:**

\*2018|41|123A|0|0.10|IRI|0.10|94|A|5/2017|-----

\*Indicates an NHS section where IRI was not collected in 2018

## Data Item 48 (PSR): Coding

- For NHS sections where posted speed limit is less than 40 mph, measured PSR can be reported
- Use Value Text Field code of "A" to indicate that Speed Limit is below 40 if PSR is reported for NHS sections



## Data Item 48 (PSR): Coding (for NHS)

#### **Pertinent Fields to be Coded:**

- Field 6 = Data Item ("PSR")
- Field 8 = Value Numeric (e.g. '3.5')
- Field 9 = Value Text ("A", for speed <40 mph)</li>
- Field 10 = Value Date (e.g. "10/2016")

### **Example Record:**

2017 | 41 | 123A | 0 | 0.10 | **PSR** | 0.10 | **3.5** | **A** | **10/2016** | -----

# Directional Pavement Metrics Reporting Options

- If pavement data/distresses (i.e. IRI, PSR, Surface Type, Rutting, Faulting, Cracking Percent) is being reported independently for both directions of travel on divided Interstate roadways, then the following data items shall be reported in the same manner:
  - Urban Code
  - Structure Type
  - Route Number
  - Directional Through Lanes

## **Directional Reporting Option**



### Interstate 90 (I-90) West

- Functional System, Facility Type, Ownership, NHS
- IRI/PSR, Rutting, Faulting, Cracking Pct.
- Urban Code, Structure Type, Route Number, Directional Through Lanes

### Interstate 90 (I-90) East

- Functional System, Facility Type, Ownership, NHS
- IRI/PSR, Rutting, Faulting, Cracking Pct.
- Urban Code, Structure Type, Route
   Number, Directional Through Lanes

## **Inventory Direction Reporting**



#### Interstate 90 (I-90) West

 Functional System, Facility Type, Ownership, NHS

### Interstate 90 (I-90) East

- Functional System, Facility Type, Ownership, NHS
- IRI/PSR, Rutting, Faulting, Cracking Pct.
- Urban Code, Structure Type, Route Number, Directional Through Lanes

## Questions???



## **Lesson Three**

## Special Networks Data Items Summary



## **Special Network Summary**

Name	Full Name	Reporting	Data
NHS	National Highway System	Annual	Roadway section that is designated as a component of the NHS
STRAHNET	Strategic Highway Network	Annual	Roadway section that is a designated as a component of the STRAHNET
TRUCK/NN	National Truck Network	Annual	Roadway section that is designated as a component of the NN as defined by 23 CFR 658 39

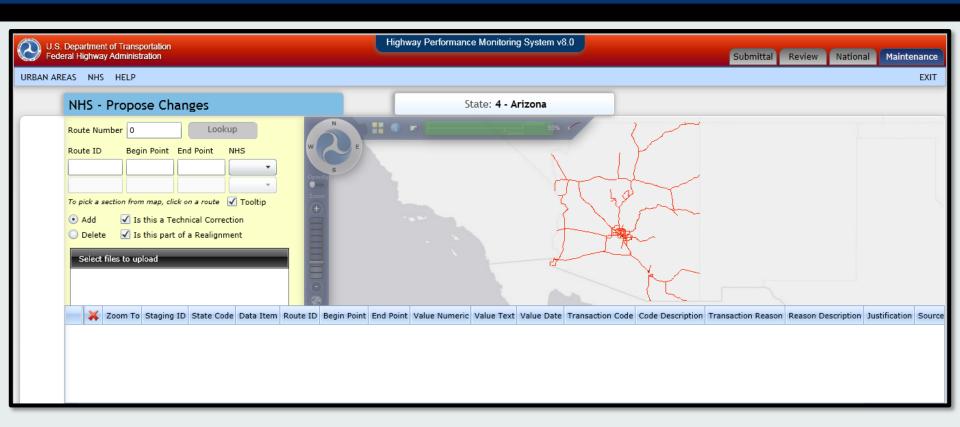
# Item 67: Future Facility (Future National Highway System)

- <u>Definition</u>: Roadway section that is a component of the pending National Highway System (NHS), including intermodal connectors
- Extent Requirement: All roadways that are designated future NHS routes

## Guidance for Special Network Items

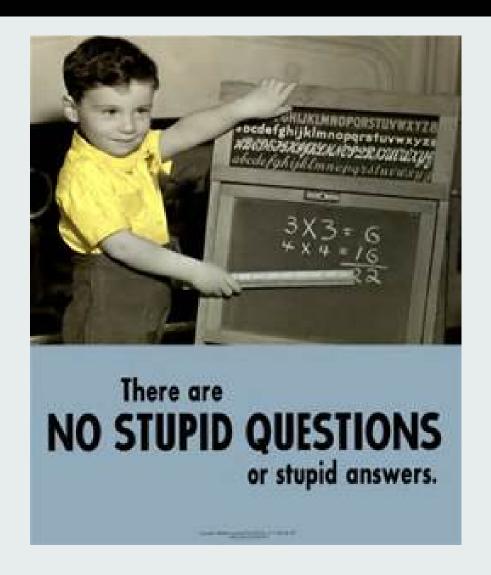
- States must continue to submit the data annually until directed otherwise
- FHWA may maintain this data at some point in the future
  - States will be responsible for submitting additions, deletions, etc. to FHWA for review/approval
- Datasets will be available to the States for reference and/or download purposes

### **HPMS Software Module for NHS**



- Transactional approach to NHS maintenance In Development
- Involves State, FHWA Division Offices and FHWA Headquarters
- Data Maintained by FHWA Available for State Download
- Other Special Networks may be added later

## Questions???



## Data Collection/Reporting Guidance (cont'd)

### For IRI purposes:

- Report the average of right and left quarter-car IRI Mean Roughness Index (MRI)
- Include structures and railroad crossings in measurement

# Item 64: NHS (National Highway System)

#### **Pertinent Fields to be Coded:**

- Field 6 = Data Item ("NHS")
- Field 8 = Value Numeric (e.g. '1')
- Field 9 = Not required
- Field 10 = Value Date (e.g. "10/2008")

### **Example Record:**

2017 | 41 | 123A | 0 | 5.62 | NHS | 5.62 | 1 | ----- | 10/2008 | -----