Speed and Class Data from a Single Loop Utilizing Inductive Loop Signature (ILS) Technology

2017 Highway Information Seminar (HIS)

Steven Jessberger

Travel Monitoring and Surveys Section

Wednesday, November 15, 2017



Office Organizational Chart

FHWA Office of Highway Policy Information David Winter, PE

Motor Fuel and Highway Finance

Ralph Davis
Mike Dougherty
Clarissa Smith
Bryant Gross
Helen Davidson
Dawn Edwards
Vacant - FTE

Highway System Performance

Chris Allen
Rob Rozycki
Tom Roff
Ron Erickson
Ronald Vaughn, PMP
Justin Clarke, AICP
Jeromy Barnes, GISP
Seemeen Hashem¹

Travel Monitoring and Surveys

Dr. Tianjia Tang, PE
Steven Jessberger
Danny Jenkins, PE
Dr. Patrick Zhang, PE
Wenjing Pu, PE
Mike Slattery
Vacant
Apara Banerjee¹



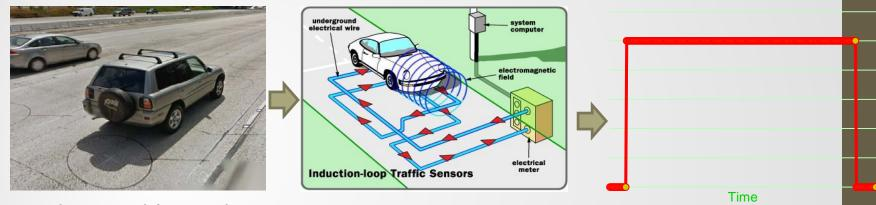
FHWA Small Business Innovation Research (SBIR)

- Phase I and II on developing a new Inductive Signature card (2015)
- Phase I on IS to re-id heavy vehicles completed in 2014
- Phase II on IS to re-id heavy vehicles completed Sept. 2017
- ILS websites: CLR Analytics (Lianyu): http://www.tpmonitor.com
 CARB website (Andre): http://freight.its.uci.edu/tams
- Inductive Loop Signature (ILS) research:
 - AK DOT 2 arterial CVC sites
 - Caltrans SBIR 21 stations (14 CCSs, 7 WIM stations) under CLR Analytics and CARB – 95 stations (about 20 WIM stations, 10 CVC sites, and 65 CCSs)
 - Minn. DOT 4 arterial signalized intersections and 2 CVC sites
 - CO DOT 3 freeway CVC sites
 - KS DOT 1 site (over 1 year)

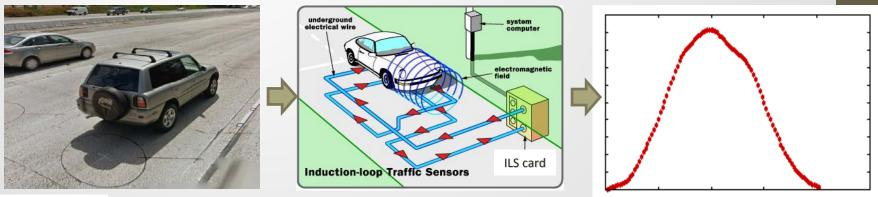


Conventional vs Advanced Loop Detector

Conventional loop detector



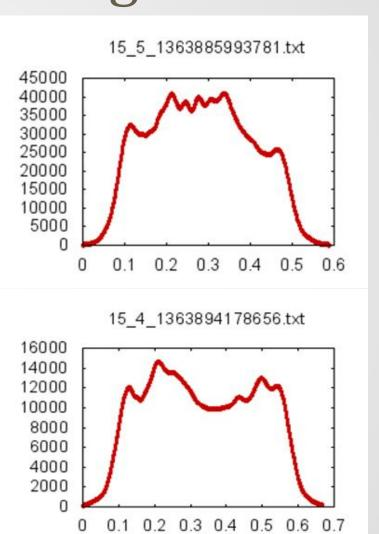
Advanced loop detector



SBIR on Inductive Signatures

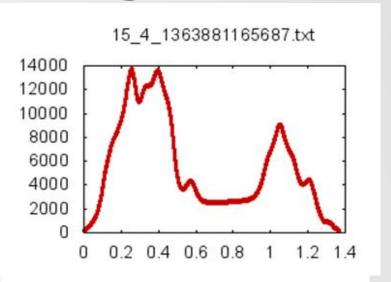




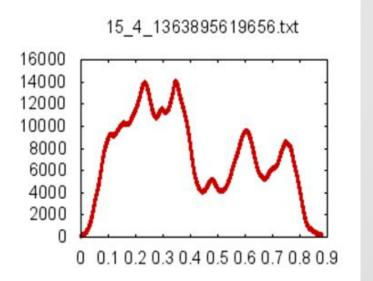


SBIR on Inductive Signatures












SBIR – on Inductive Signatures

- Transfer traffic information from site to site:
 - WIM site data weights, spacings, length, speed and class
 - Axle Class site data spacings, length (maybe), speed and class
 - Length Class/Speed site data length, speed and length class
 - Volume site data volume only (now can be WIM/Class)
- Travel time and travel time reliability link based
- Speed at nearly any location works at speeds under 5 mph and only needs one loop per lane for both speed and class
- Origin and destination data for most vehicles
- Travel by 120 unique vehicle types proven in CA field demonstration



SBIR on Inductive Loop Signature and Re-Identifying Vehicles Utilizing Single Loop Detectors

Objective: Research the suitability of using the newly developed Inductive Signature (IS) card for re-identification of vehicles on a roadway network between volume, class and weight data sites utilizing only a single loop per lane. Use heavy vehicle IS data to determine matching rates, speed, travel time and O & D information unique to the vehicle class data. This field demonstration of over 250 sq. miles involved developing synchronization methods, video processing methods and automatic signature coding of vehicle attributes. Develop from this data a vehicle classification library and IS data set that works with the 2016 TMG.

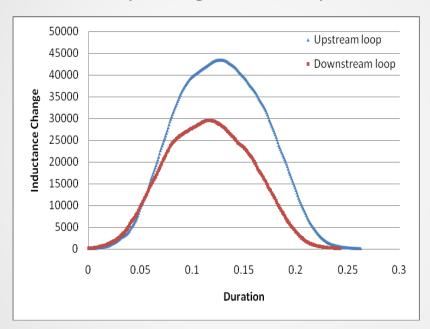
TMG PVF data - Vehicle Signature or Other Use Field (Columns 29-32) - Optional

Enter the vehicle unique loop or magnetic signature using the right-most digits first.

- Digit 1 (Column 29) = contains the vehicle type code: 1, 2, 3, 4, 5 (classes 5-7), 6 (classes 8-10) or 7 (classes 11-13)
- ➤ Digit 2 (Column 30) = the # of axles for the vehicle. If more than 9 axles are observed, code alphanumerically, where 10 = A, 11 = B, etc...
- Digit 3 = body style (being defined now)
- Digit 4 = specific body style or trailer attributes (being defined now) (Note: more details for coding Digits 3 and 4 are currently being determined and will be posted on the FHWA's website when they are completed.)

Same Vehicle's Signatures

Very similar but NOT exactly the same, because of different vehicle speed, vehicle offset, loop configuration, loop condition and detection sensitivity settings ...



(a) Raw signature

Upstream: 316 data points;

Downstream: 292 data points.

(b) X & Y-axis normalized signature

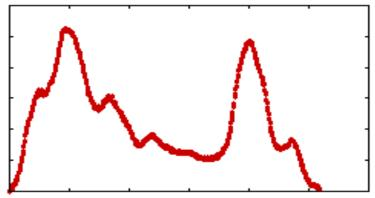
Upstream: 60 data points;

Downstream: 60 data points.



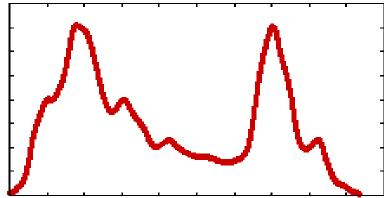
Same Vehicle at Different Detector Stations (19 miles apart)





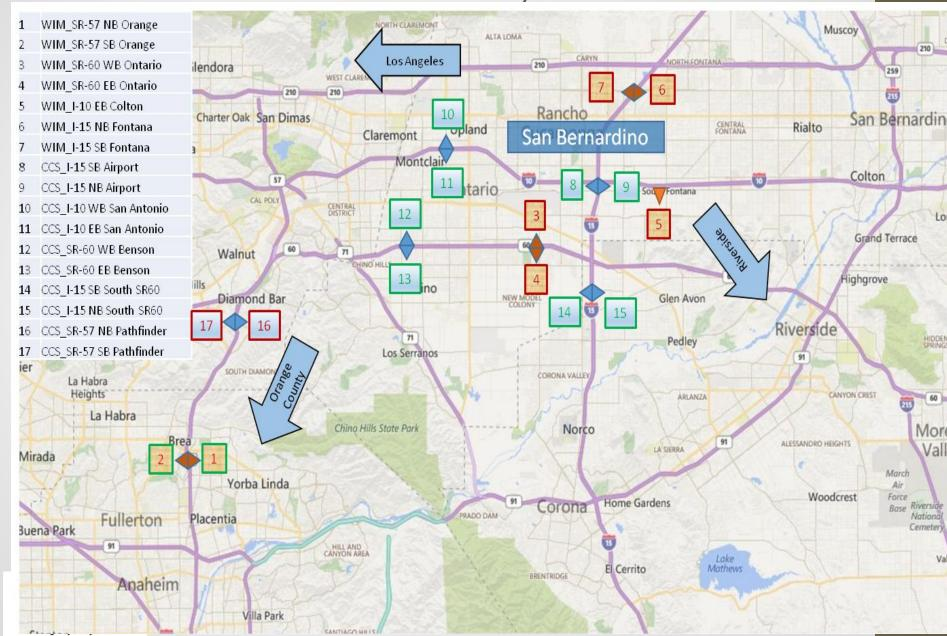
Upstream: SR-57 SB at Lambert (WIM station, square loop)





Downstream: I-5 SB at Yale (counting station, round loop)

Southern California Study Area



Signature Data for Different Types of Vehicles in Colorado



Questions and Comments

SBIR Research COR and FHWA Manager

Steven Jessberger 1200 New Jersey Ave. SE Washington DC 20590

202-366-5052 steven.Jessberger@dot.gov

