
Permit Process Challenges



Matthew Hedge C.P.O. Manager PA Department of Transportation 717.772.5462 www.dot.state.pa.us



Planning



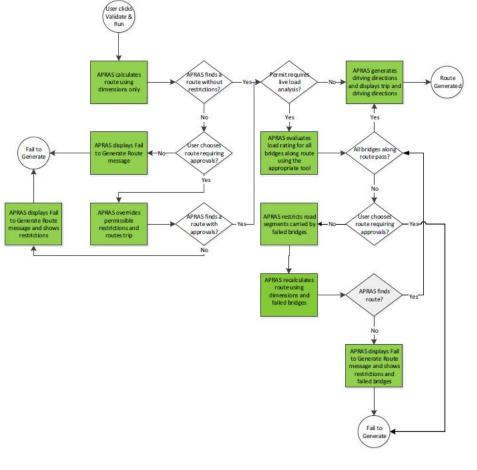


Allow Lead Time





Analysis Takes Time





Use Available Resources

MAPS

To see maps available for ordering, please review our Sales Store list.

TOURISM & TRANSPORTATION

<u>Full Statewide Tourism and Transportation Map</u> (PDF) <u>Northwest Quadrant</u> (PDF), <u>Northeast Quadrant</u> (PDF) <u>Southwest Quadrant</u> (PDF), <u>Southeast Quadrant</u> (PDF)

Mileage Chart (PDF), Community Index - Pub. 315 (PDF)

Metropolitan Areas

Allentown, Bethlehem, Easton (PDF) Altoona (PDF) Capitol Complex (PDF) Erie (PDF)

MAP RESOURCES

Local Road Program

Traffic Volume

Historic Transportation

County Type 10

County Type 10 (Historic)

County Type 3

Township Type 5, Borough Type 5B & City Type 5C

MPMS-IQ Mapping




Errors





Use Accurate Information



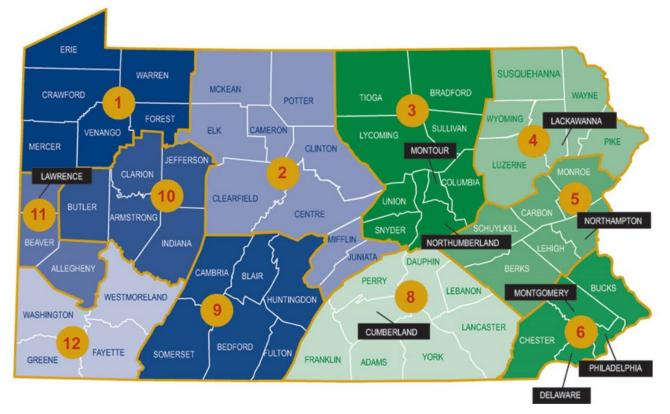


Pay Attention To Details





Communications



Central Office



Internal State Issues





Funding





Automation

PA.GOV APRAS Permitting System








Online Permit Program




Special Cases





Laws, Regulations and Policies





Provision Sheets



