## Pavement Management Quarterly Webinar Pavement Management Roadmap Theme 2: Pavement Management Analysis Tools & Other Applications

June 8, 2023

FEDERAL HIGHWAY ADMINISTRATION (FHWA)
IN COOPERATION WITH:

AASHTO COMMITTEE ON MATERIALS AND PAVEMENTS (COMP)
TRB AKT10, PAVEMENT MANAGEMENT SYSTEMS
TRB AKP10, PAVEMENT CONDITION EVALUATION



## Housekeeping

- This webinar is being recorded. The link will be available at FHWA's Pavement Management website:
  - https://www.fhwa.dot.gov/pavement/mana.cfm
- All phone lines will be muted during presentations.
- Questions: Post in the chat pod.



Images: Pixabay

#### **Disclaimers**

- Except for any statutes or regulations cited, the contents of this
  presentation do not have the force and effect of law and are not meant to
  bind the public in any way. This presentation is intended only to provide
  information to the public regarding existing requirements under the law or
  agency policies.
- This webinar is being co-presented by FHWA and outside parties. The views and opinions expressed in this presentation are the presenters' and do not necessarily reflect those of FHWA or the U.S. Department of Transportation (USDOT). The contents do not necessarily reflect the official policy of the USDOT.

#### **Webinar Series**

- PAVEMENT MANAGEMENT PERFORMANCE MANAGEMENT
  - Various Topics
- Thursday (quarterly schedule)
  - Next webinar: TBD

#### **Pavement Management Roadmap:**

Pavement Management & Performance - Technology Transfer:

https://www.fhwa.dot.gov/pavement/mana.cfm



Image: FHWA approved



## Agenda

TOPIC	SPEAKER	
Introduction	Christy Poon-Atkins, P.E., Federal Highway Administration (FHWA)	
Theme 2: Pavement Management Analysis Tools and Other Applications – Moderator	Brad Allen. P.E., Applied Pavement Technology (APTech); FHWA contractor	
The Consideration of Pavement Management System Data in Pavement Design	Robert J. Blight, New Jersey Department of Transportation (NJDOT)	
The Implementation of Greenhouse Gas Emission Considerations in Pavement Management	<ul> <li>John Harvey, PhD., P.E., Civil &amp; Environmental Engineering;</li> <li>Univ. of CA – Davis (UC Davis)</li> <li>Imad Basheer, Ph.D., P.E., Caltrans Office of Pavement Management</li> <li>Jeremy Lea, Ph.D., UC Davis Pavement Research Center</li> </ul>	
Discussion & Questions	All	
Adjourn		



## Pavement Management Roadmap Theme 2: Pavement Management Analysis Tools & Other Applications



Christy Poon-Atkins Fed. Highway Admin. (FHWA)



Brad Allen FHWA Contractor





Robert Blight New Jersey DOT



Dr. John Harvey UC Davis



Dr. Imad Basheer Caltrans



Jeremy Lea UC Davis



# The Updated Pavement Management Roadmap

Theme 2: Pavement Management Analysis Tools and Other Applications



**Administration** 

## Disclaimers

- Except for any statutes or regulations cited, the contents of this
  presentation do not have the force and effect of law and are not meant to
  bind the public in any way. This presentation is intended only to provide
  information to the public regarding existing requirements under the law or
  agency policies.
- The U.S. Government does not endorse products, manufacturers, or outside entities. Trademarks, names, or logos appear in this video only because they are considered essential to the objective of the document. They are included for informational purposes only and are not intended to reflect a preference, approval, or endorsement of any one product or entity.
- Unless otherwise noted, Applied Pavement Technology, Inc. is the source for all images in this presentation.

## **Presentation Approach**

- 1.0 Background
- 2.0 Gap Assessment
- 3.0 Pavement Management Roadmap Suggestions

## 1.0 Background

**Project Objectives** 

**Project Approach** 

## **Project Objectives**

- Provide an Updated Pavement Management Roadmap
  - » Present a 10-year strategy to drive:
    - Research
    - Transformative innovation development
    - Technology transfer activities
  - » Continue to improve pavement management practices

## **Project Approach**





## Theme 2: Pavement Management Analysis Tools & Other Applications

Gap Topic 2-1: Modeling

Gap Topic 2-2: Support for Transportation Performance Management


(TPM) and Transportation Asset Management (TAM)

Gap Topic 2-3: Project Selection

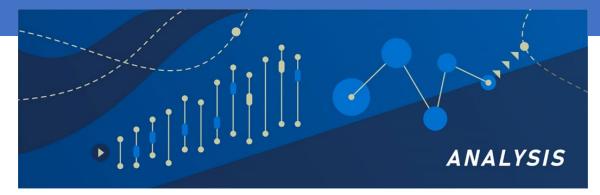
Gap Topic 2-4: Other Applications for PMS Data & Analysis

## 3.0 Pavement Management Roadmap Suggestions

Note: The suggested activities are based on the gap assessment and outreach activities. There are no commitments to funding the suggestions implied by the FHWA or any other agency.



## **Improvement Areas – Theme 2**



Performance Modeling — Enhance the reliability and level of confidence in pavement performance models.

Treatment Rules and Impacts — Refine treatment rules and impacts to improve project and treatment suggestions.

PMS Analysis — Strengthen the use of pavement management software to support agency investment- and project-planning decisions.

Performance Measures — Support the expanded use of existing performance measures at the Federal, State, and local levels.

## Types of Actions Suggested



Note: The suggested activities are based on the gap assessment and outreach activities. There are no commitments to funding the suggestions implied by the FHWA or any other agency.

## Please Enter Questions in the Q&A Pod

FHWA Pavements webpage:

https://www.fhwa.dot.gov/pavement/



## State Methods New Jersey DOT &

California DOT (Caltrans) – University of California-Davis (UC Davis)

## CONSIDERATION OF PAVEMENT MANAGEMENT SYSTEM DATA IN PAVEMENT DESIGN

NEW JERSEY DEPARTMENT OF TRANSPORTATION



### **OVERVIEW**

- Introduction
- Organizational Structure
- Pavement Management Practices and Procedures
- Pavement Design Practices and Procedures
- Summary

## INTRODUCTION – PAVEMENT & DRAINAGE MANAGEMENT & TECHNOLOGY

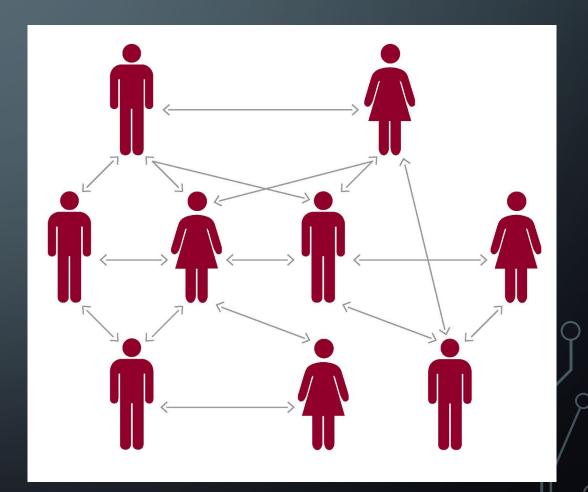
Pavement Management

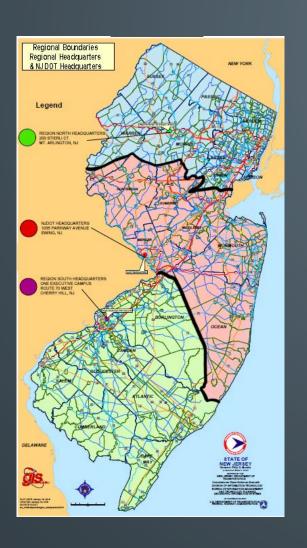
Pavement Design & Technology

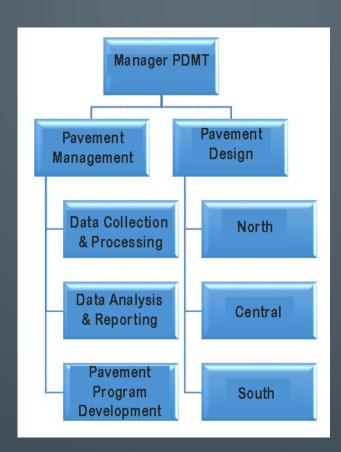
Drainage Management Guiderail Management

## ORGANIZATIONAL STRUCTURE

- Pavement Management/Pavement Design
  - Housed together
  - Centralized programming and design
  - Regional offices for Operations, Materials and Construction







#### PAVEMENT HEADQUARTERS -ORGANIZATION

- Close coordination between Pavement Management and Pavement Design teams
- Coordination between
   Pavement Design and other
   stakeholders
  - Operations and Maintenance
  - Project Management
  - Construction & Materials

## PRIMARY GOALS

Improving the quality and performance of pavements and minimizing costs through best Pavement Management & Design practices to achieve NJDOT Mission.

Support NJ Transportation Asset Management (A risk-based process through which highway assets are managed across their whole life cycle to serve the needs of roadway users most cost-effectively.)

#### **PAVEMENT MANAGEMENT**



COLLECT HIGHWAY
PAVEMENT CONDITION DATA
(ANNUALLY)



ANALYZE DATA & ASSESS CONDITION OF ROADWAY NETWORK



DATA QC BY PM AND PD STAFF



DEVELOP LIST OF PROPOSED

NEEDS FOR
RESURFACING/REHAB/RECO

N & PRESERVATION

PROJECTS



OPTIMIZE CONDITION AND FUTURE PERFORMANCE OF THE NETWORK

## DATA COLLECTION (SHS & NHS)

 Annual collection (approx. 5000 miles) of mainline pavement condition, except for skid data which is on an as need basis

HPMS requires NHS Interstate annually and Non-Interstate every other year

Note: We also collect condition data on Palisade Parkway and Garden State Parkway which are not SHS

- Network inventory data collected from rightmost lane only in both directions of travel (HPMS requires only in primary direction)
- Data processed & recorded in 1/10-mile intervals (HPMS also requires reporting every 1/10th mile)

## PMS TESTING EQUIPMENT

HIGH SPEED PROFILER/AUTOMATED DATA COLLECTION




## LOCKED WHEEL SKID RESISTANCE TESTING



### PAVEMENT DATA COLLECTED BY IN-HOUSE CREW

#### High Resolution Video Images

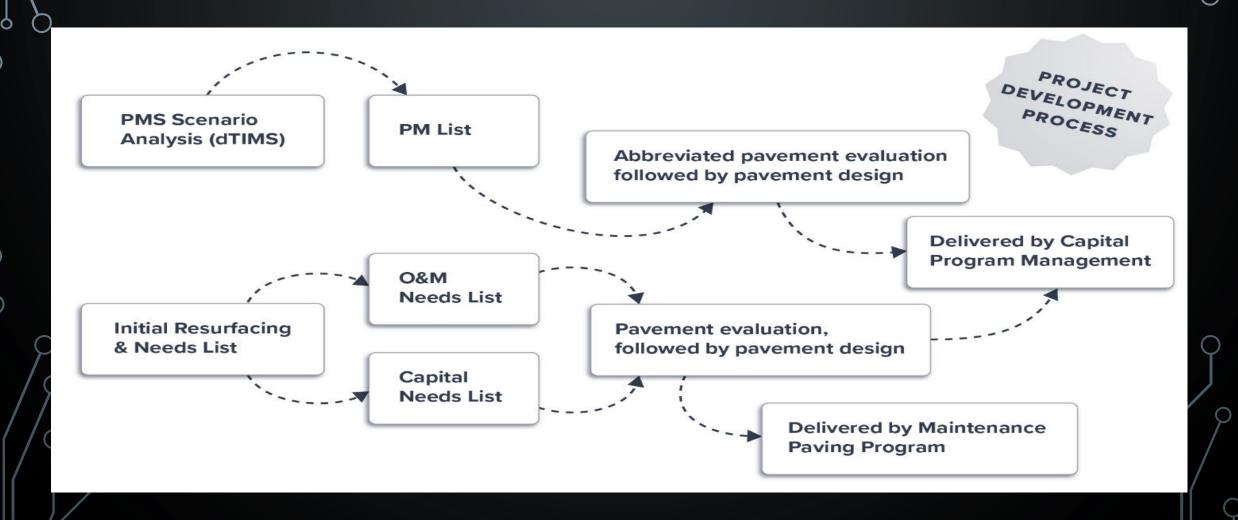
- Right of Way
  - Downward 3 D Camera for cracking identification and severity
- International Roughness Index (IRI)
  - Lasers measure deviations of the pavement surface from a perfectly flat condition & develop road profile
- Rut depth
  - Depressions in wheel paths
- Macro Texture



Note: The appearance of this cover page is slightly different from the original. Minor edits to text color were performed to comply with 508 requirements with owner's permission.

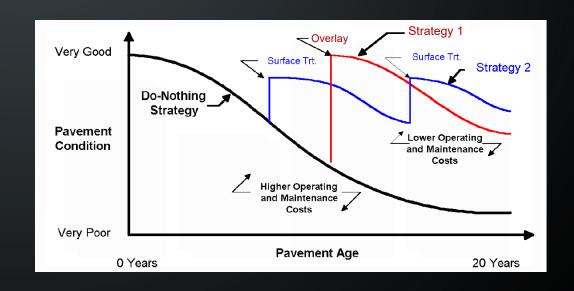
- Collected data is analyzed by in-house team.
- QC of data is performed by both Pavement Management and Pavement Design teams in accordance with FHWA approved Data Quality Management Manual

## PAVEMENT PROJECT INITIATION PROCESS



## PAVEMENT MANAGEMENT – PAVEMENT NEEDS LIST GENERATION & SYSTEM PERFORMANCE

- dTIMS is Pavement Management Analyses Software for Life Cycle Cost Analyses
- Develop optimal treatment scenarios
- Predict System performance for various budgets




## IN-HOUSE PAVEMENT PROJECT NEEDS LISTS IDENTIFICATION & DEVELOPMENT



- Preservation
  - Time and Condition Based
  - Good to fair condition of pavement is considered.
- Resurfacing/Rehabilitation/Reconstruction
  - Condition Based
  - Poor to fair condition of pavement is considered
  - Identify at project level review from the resurfacing list.

### PRESERVATION PROJECT SELECTION

- Time based (2 8-years age of last treatment)
- Assess condition and performance
- Select specific preservation treatment based on
  - Road type
  - Condition
  - Traffic volumes
  - Other unique project characteristics

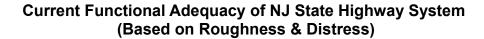


## PAVEMENT CONDITION CRITERIA

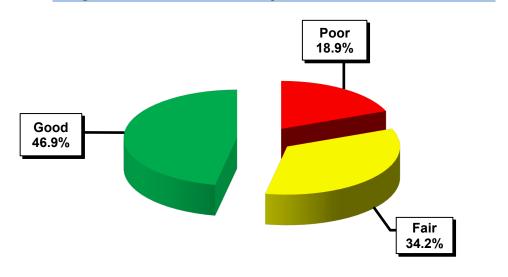
SDI equation and triggers are being re-evaluated for the automated distresses

Condition Status	Condition Index Criteria (IRI = International Roughness Index, in/mi; SDI = Surface Distress Index, 0 – 5 Scale)	Potential Pavement Treatment Needs
Deficient (Poor)	IRI > 170 <i>OR</i> SDI ≤ 2.4	Resurfacing/Rehab/Reconstruct
Fair (95	SDI / IRI Combinations Between Good & Deficient	Resurfacing/Rehab/Reconstruct Or
	(95 ≤ IRI ≤ 170 <i>And</i> SDI > 2.4) <i>OR</i> (IRI < 95 <i>And</i> 2.4 < SDI < 3.5)	Do Nothing Or Preservation
Good	IRI < 95 <i>AND</i> SDI ≥ 3.5	Preservation or Do Nothing

## STATUS OF NJ STATE HIGHWAY SYSTEM PAVEMENTS

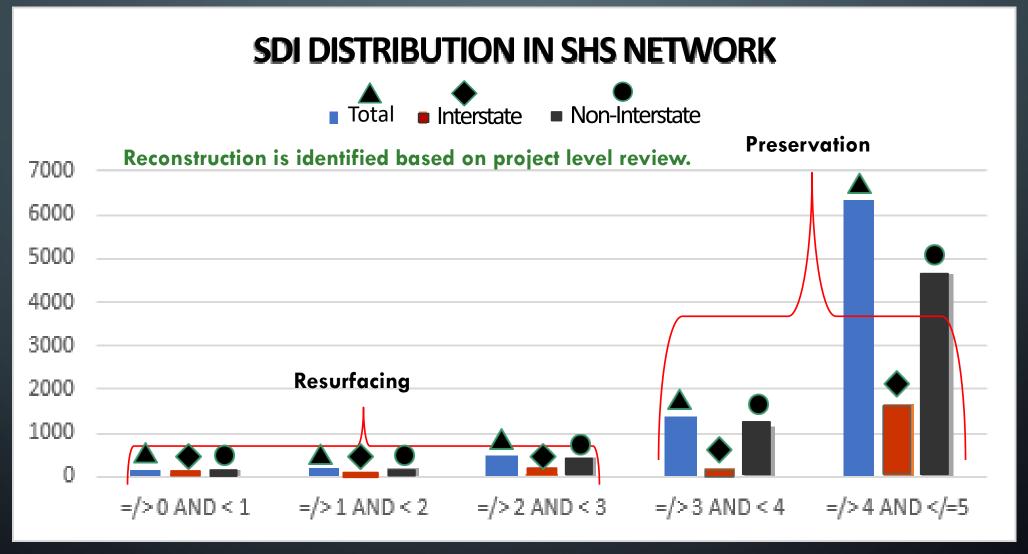



#### Target State of GOOD Repair= 80% Good and Fair



Source: NJDOT Pavement Management System, 2022 Data

#### FUTURE STRATEGY FOR RESURFACING AND PRESERVATION PROJECTS





## PAVEMENT MANAGEMENT TO DESIGN WORKFLOW

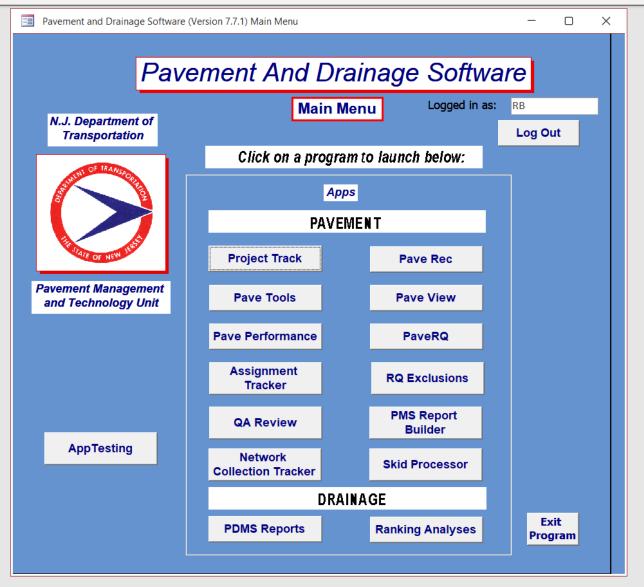
- In house designed and developed software application
- "One-Stop Shopping" for Pavement Design, Pavement Management, and Drainage Management staff



# PAVEMENT DESIGN – PAVEMENT EVALUATION

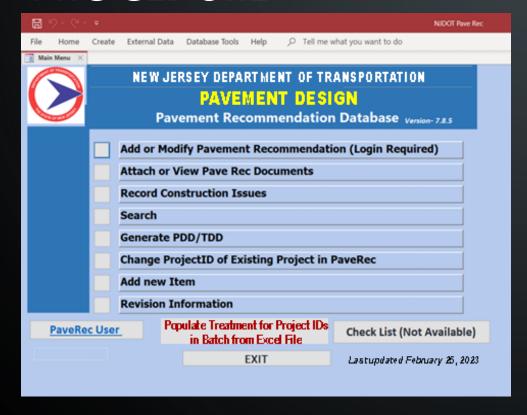
- Pavement evaluation:
- Consultants perform project level pavement evaluation report:
  - FWD, coring, DCP and GPR.
  - Existing pavement layer thickness, material and subgrade properties, condition, and any drainage issues.
  - AASHTO soil classification.
  - Traffic data.
- Pavement Design Unit (PDU):
  - Reviews, analyzes and derives inputs for pavement design.
  - Recommends appropriate treatment options.

File External Data Database Tools Help ∇ Tell me what you want to do Create



Note: The appearance of this software screenshot is slightly different from the original. Minor edits to text size and color were performed to comply with 508 requirements with owner's permission.

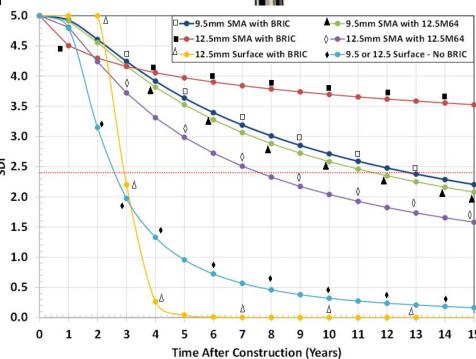
# PAVEMENT DESIGN: PROCEDURE





Note: The appearance of these software and webpage screenshots are slightly different from the originals. Minor edits to text size and color were performed to comply with 508 requirements with owner's permission.





# PAVEMENT DESIGN: PROCEDURE


- Evaluate design efficiency using pavement evaluation and past performance data.
  - Additional performance achieved through enhanced materials (SMA, BRIC, BRBC)
- Modify/enhance pavement management performance models and pavement design recommendations based upon performance
  - Life Cycle Cost Analysis

# SUMMARY – COMMUNICATION, EVALUATION, FEEDBACK & ADJUSTMENT

- Pavement Management/Pavement Design In the same Unit under Highway Design
- Pavement management and pavement design staff intimately involved in PMS data QC
- Pavement Decision Making centralized and based on project level pavement evaluation
- Multiple PM and PD databases, applications and data resources to enhance communication and assist PD/PM staff to design/manage costeffective treatments and optimal network performance.
- Pavement designers provide constant feedback to pavement management on appropriateness of a treatment recommendation.



#### SUMMARY — BARRIERS & SOLUTIONS




- Project Delivery time
- Structural Health Assessment
- Construction & Materials Quality Data in PMS
- More Reliable Performance Modeling
- Other opportunities for improvements
  - Continued improvement to data quality, mapping, and data resource and technology coordination

#### QUESTIONS

Robert Blight, Manager

NJDOT Bureau of Pavement & Drainage Management & Technology

Robert.Blight@dot.nj.gov



## The Implementation of Greenhouse Gas Emission Considerations in Pavement Management

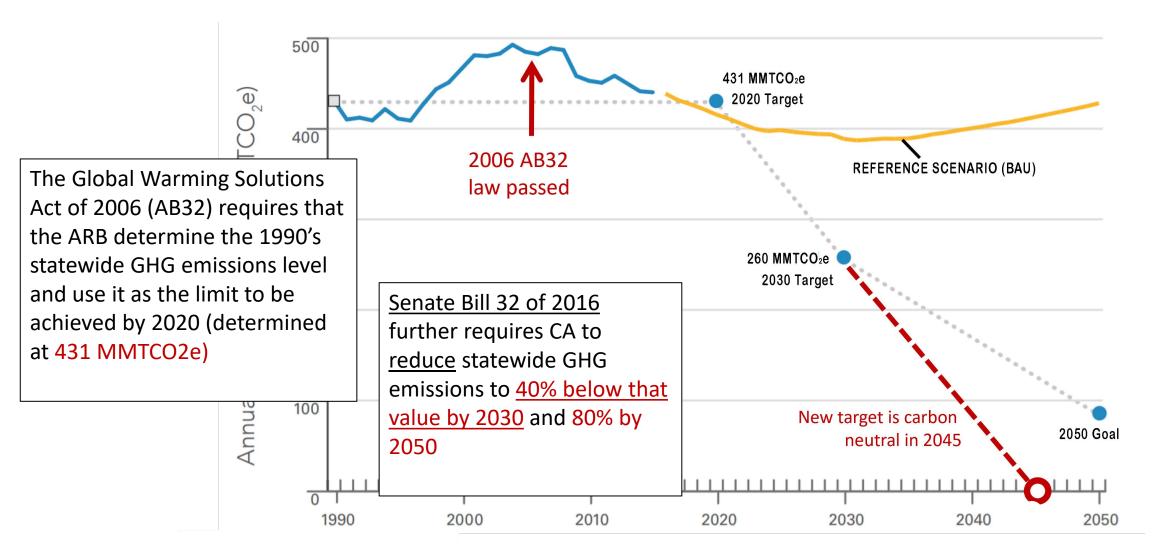
Pavement Management Quarterly Webinar June 8<sup>th</sup>, 2023

John Harvey, Jeremy Lea (UCPRC) Imad Basheer (Caltrans)



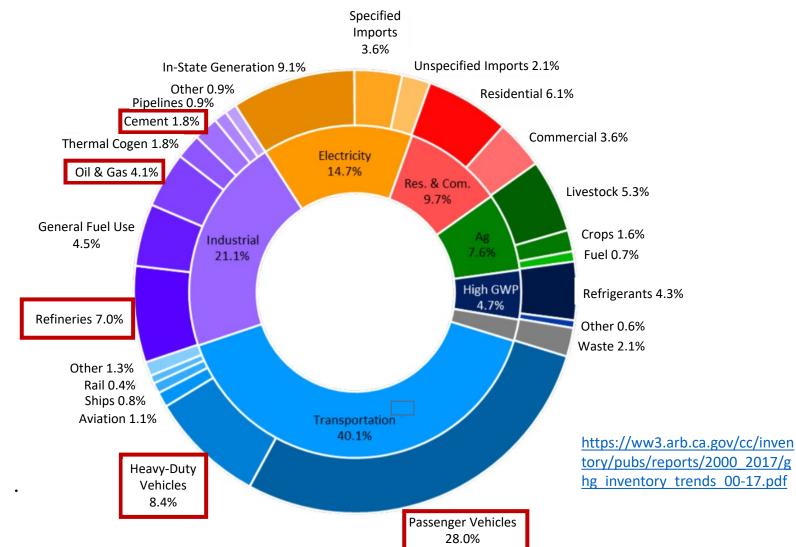


#### California State GHG Goals



## **GHG by Economic Sector**

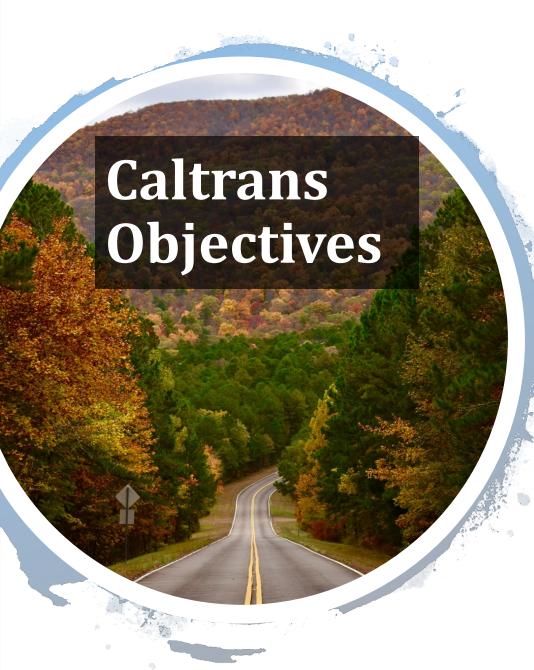
- Transportation sector is the <u>largest</u> source
- 40% of the emissions from transportation
  - 96% from tailpipe of cars and trucks
  - 170 MMTCO<sub>2</sub>e in 2016
- Pavement materials also have significant contributions



#### **Pavements & GHG**

- State DOTs lack tools to quantify GHG emissions related to pavements, or metrics to quantify GHG changes
- Caltrans and the California
   Transportation Commission want to integrate climate change into transportation planning
- How can Caltrans, through <u>Pavement</u> <u>Management</u> reduce their GHG emission contribution to the total Transportation Sector's amount?





- Enhance effectiveness of Caltrans' PMS (known as PaveM) for quantification of GHG emissions from construction
- activities and due to ride quality
- Evaluate and compare GHG changes from optimization goals and funding levels
- Evaluate environmental & economical benefits to both pavement agencies & highway users
- Provide Caltrans with a tool to evaluate means that are <u>within its control</u> to
   reduce GHG emission on the state highway network

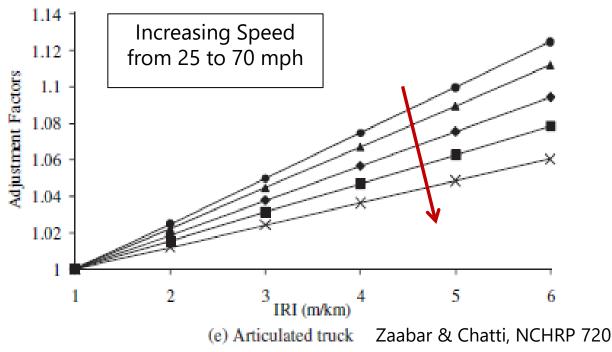
#### **Sources of Pavement GHG**

- GHG emissions pertain to 3 stages in pavement life:
  - Materials production/transportation
  - Construction
  - Use (vehicle operation/fuel use)
- Quantification of GHG emissions during pavement life is performed in these 3 stages
  - At a project level this is done through Life-Cycle Assessment
  - The first two phases can be merged into one construction "cost"



#### **Traffic emissions**

- Vehicle emissions depend on vehicle, engine, tires, speed, mass, slope, curvature, air temperature/density, roughness, deflection and other factors
- Large VMT means we can rely on the law of large numbers (regression to the mean)
- Active area of research







#### Information needed to calculate GHG in PMS

- Materials & Construction GHG for each treatment
  - ☐ From life-cycle assessment
- Traffic per lane
  - Broken down into vehicle classes (truck type)
  - Speed and weight distributions if possible
- IRI for all lanes on the section and IRI prediction models
  - Outside lane IRI can be used to predict inner lanes
- GHG from vehicles
  - ☐ Broken down into the same vehicle classes





#### **Calculation Procedure**

$$E[GHG_y|R,IRI] = E[GHG_y^{M&C}|R] + \sum_{v=1}^{V} \sum_{i=1}^{N_v} E[GHG_y^{use}|IRI,\boldsymbol{\theta},v]$$
$$= E[GHG_y^{M&C}|R] + N \times P[V=v] \times E[GHG_y^{use}|IRI,\boldsymbol{\theta},v]$$

For year y, with treatment R and current IRI, where v=1..V are the vehicle classes, and  $N=\sum_{v}N_{v}$  is the total traffic volume and per class volumes and  $\theta$  is a set of other explanatory variables. Simplify to:

$$E[GHG_y^{use}|IRI, \boldsymbol{\theta}, v] = a_v + b_v \times IRI$$



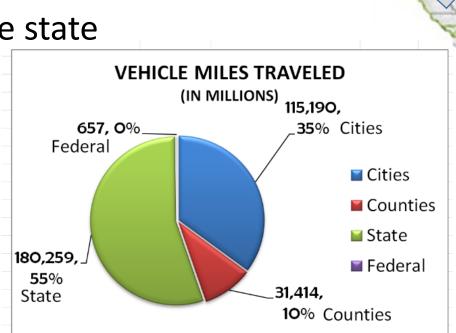


#### **Baseline GHG Level**

- Entire CA state highway network
- "2016 APCS" snapshot of IRI
- Total calculated by PaveM
- GHG=88.1 MMTCO<sub>2</sub>e (1 year)
  - Out of 170 MMTCO<sub>2</sub>e for transportation sector

This matches with the state

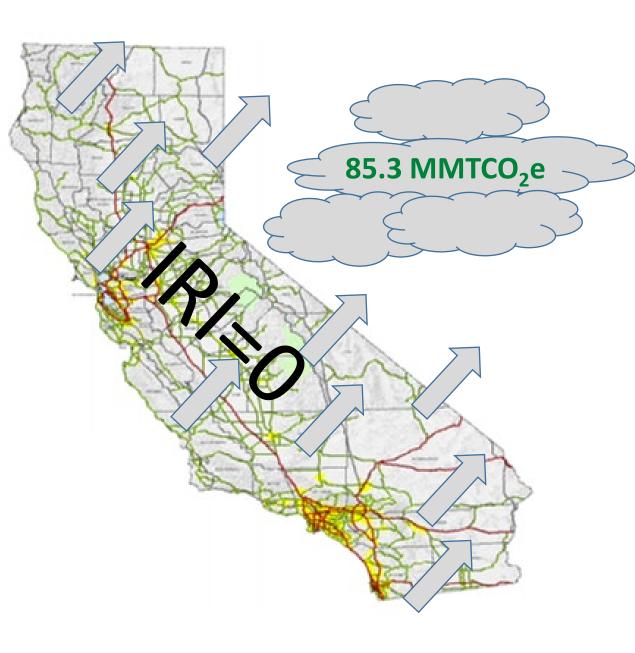
highway VMT (55%) of total



88.1 MMTCO<sub>2</sub>e

## Ideal (minimum) GHG

- Ideal if all pavement IRIs drop down to zero! Although, a more practical level is IRI=40 in/mile
- This (IRI=0) drops the current level of GHG of 88.1 MMTCO2 per year to 85.3 MMTCO<sub>2</sub>e. A reduction of 2.8 MMTCO2e on state highway network. Assuming IRI stays zero and no GHG from construction
- As pavement engineers this is the greatest reduction that we can achieve with pavement management



#### Future Capabilities

- Allow PMS to select projects based on minimization of GHG
- Generate GHG dashboards and GIS maps directly from PaveM
- Improved integration of project-level LCA (using elCAP) and LCCA with PMS
  - Optimized decision trees
  - □ Increased integration of data and models
- NAPA sponsored framework for implementation of these ideas into other state PMSs





## Some thoughts

- Does not include electrification of the fleet
  - Emissions equates to energy, which for EVs equates to range
  - Smooth pavement will continue to be important
- Smoothness specifications and "building it smooth" are going to be more important in the future
- Pavement will not solve climate change
  - But good pavement management can play a part
  - ☐ Projects that show long-term GHG savings (via LCA) might be eligible for alternative funding sources





■ Thank you!

■ Thanks to many colleagues at Caltrans and UCPRC





#### **Questions?**



#### Thanks!

LaToya Johnson, P.E.

(202)366-0479

LaToya.Johnson@dot.gov

Christy Poon-Atkins, P.E.

(202)893-0559

Christy.Poon-Atkins@dot.gov



U.S. Department of Transportation

**Federal Highway Administration** 

