State Statistical Abstracts

Virginia 2015



Population

8,382,993

2.6% of national



Land Area (sq. miles)

39,490

1.1% of national





Vehicle Miles Traveled (millions)

82,625

2.7% of national



Public Road Length (miles)

75,062

1.8% of national





4.8 M -

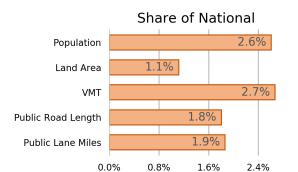


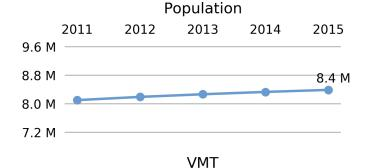
Public Road Lane Miles

162,935

1.9% of national

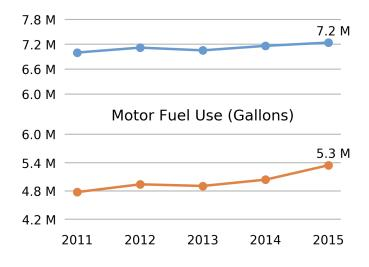






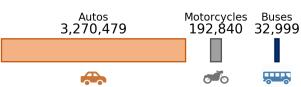


Vehicle Registrations



Vehicle Registrations 7,238,905 2.7% of national

Trucks 3,742,587



State Statistical Abstracts 2015

Public Road Length

Percent of State (in miles) 65.2% 48,943 Local 13.3% 9,987 **Major Collector** 7.5% 5,646 Minor Collector 5,895 7.9% Minor Arterial Principle Arterials 3,022 4.0% Freeways & Expressways | 447 0.6% 1.5% Interstate 1,122

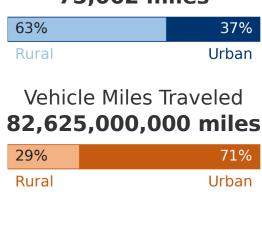
Public Road Lane Miles

(in miles)	Percent of State Percent of National
	97,889 60.1%
20,717	12.7% 1.9%
11,381	7.0% 2.1%
14,261	8.8% 2.5%
11,398	7.0% 2.4%
1,901	1.2% 2.4%
5,388	3.3%

Share of Road Miles and Vehicle Miles Traveled

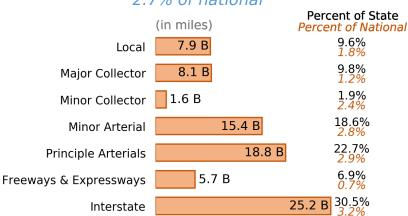
(miles)	00.60=
75,062	82,625
Local 65.2%	9.6% •
Major Collector 13.3%	9.8% •
Minor Collector 7.5% ○	1.9% •
Minor Arterial 7.9% ○	18.6%
Principle Arterials 4.0% •	22.7%
Freeways & Expressways 0.6% ·	6.9% •
Interstate 1.5% °	30.5%

Public Road Length **75,062 miles**

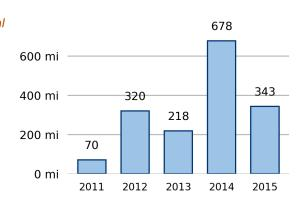


Vehicle Miles Traveled (Millions) **82,625**

2.7% of national



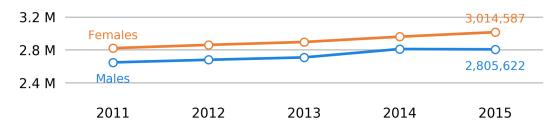
New Lane Miles Added Annually

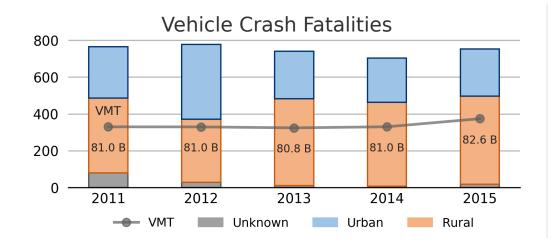


Virginia Page 2 of 3

State Statistical Abstracts 2015







Motor Fuel Use
5,341,084
(gallons)

State Tax Rate
(per gallon)
Gasoline \$0.16
Diesel \$0.20

Highway Funding Revenue \$5,297,071

(thousands) \$300,993 \$1,232,499 \$145,821 \$1,682,970 \$146,840 \$147,606 \$1,640,342 Other State Bonds Federal General Fund Highway User Local Miscellaneous **Payments** Appropriations Řevenues Governments Imposts and Other

Highway Funding Expenditures \$5,234,965

(thousands)



Virginia Page 3 of 3