

2.1% of national

AR

Highway Statistics Series

State Statistical Abstracts

Public Road Length					
	(in miles)	Percent of State Percent of National	(in		
Local		94,744 71.9% 3.3%			
Major Collector	18,878	14.3% 3.5%			
Minor Collector	6,315	4.8% 2.3%			
Minor Arterial	6,128	4.6% 2.5%			
Principal Arterials	2,856	2.2% 1.8%			
Freeways & Expressways	1,507	1.1%	0		
Interstate	1,380	1.0%			

Share of Road Miles and Vehicle Miles Traveled

	Road Length (miles)	VMT (millions)
	131,807	74,019
Local	71.9%	19.3% 🔴
Major Collector	14.3%	11.5% 🛑
Minor Collector	4.8% •	1.0% •
Minor Arterial	4.6% •	13.5% 🔴
Principal Arterials	2.2% •	12.8% 🛑
Freeways & Expressways	1.1% •	13.2% 🛑
Interstate	1.0% ·	28.8%

Public Road Length 131,807 miles

82%	18%
Rural	Jrban

Vehicle Miles Traveled 74,018,576,463 miles

41%	59%
Rural	Urban

Vehicle Miles Traveled (Millions) 74,019

8.5 B

10.0 B

9.4 B

9.8 B

14.3 B

19.3% <u>3.3%</u>

11.5%

2.3%

1.0% 1.2%

13.5%

1.8%

12.8%

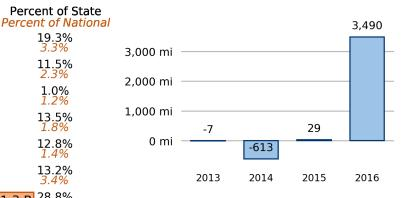
1.4%13.2%

3.4%

2.6%

21.3 B 28.8%

New Lane Miles Added Annually



2.3% of national (in miles)

Local

Minor Collector 763.1 M

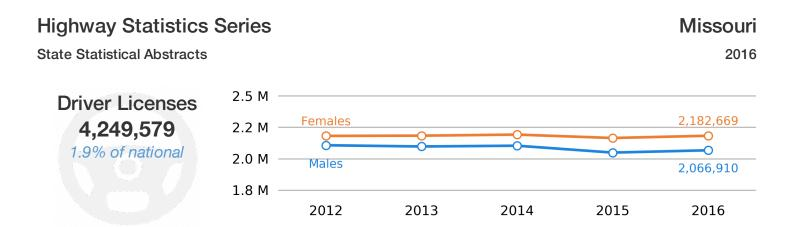
Major Collector

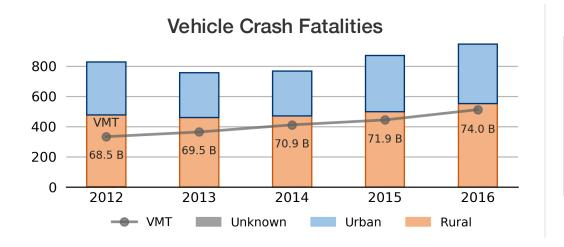
Minor Arterial

Principal Arterials

Freeways & Expressways
Interstate

nt of State of National	(in miles)	Percent of State Percent of Nation	
1.9% .3%		189,487 68.5%	
4.3% .5%	39,440	14.3% <i>3.6%</i>	
.8% .3%	12,737	4.6% 2.3%	
.6% .5%	13,884	5.0% 2.4%	
2.2% 8%	8,119	2.9%	
.1%	6,288	2.3%	
.0%	6,539	2.4% 2.9%	





Motor Fuel Use 4,306,845 (thousand gallons) State Tax Rate (per gallon) Gasoline \$0.170 Diesel \$0.170

Highway Funding Revenue \$2,273,919

(thousands)

